# German Village Parking Management Plan

### Tuesday, April 4, 2023





# **Parking & Mobility Services**

- Justin Goodwin Division Administrator
- Amanda Ford Policies & Strategies
- Mark Springer Parking Enforcement
- Dave Orahood Business Office & Meter Operations
- Kristian Sims Mobility & Parking Planner
- Michael Liggett Transportation Planner
- Emma Kogge Transportation Planner



### Agenda

- Meeting Goals
- Strategic Parking Plan Update
- Defining a Parking Study
- What We've Heard
- Q & A Forum
- Next Steps





# **Meeting Goals**

- Listen...Listen...Listen
- Gather information
  - High demand parking areas
  - Peak parking demand times of day and days of week
  - Appropriate boundaries for the study
  - Mobility requests
- Facilitate one-on-one/small group discussions
- Answer general mobility & parking questions



# Strategic Parking Plan (2019)

- Plan outlined existing conditions and made parking management recommendations for:
  - University District
  - Franklinton
  - Downtown
  - South of Downtown
    Neighborhoods
- Not a one size fits all approach, each area is unique

- Data is outdated but serves as a good baseline
- Tackling key recommendations in May 2023:
  - Virtual permitting
  - LPR enforcement





# **Virtual Permitting**

- Scheduled to start June 1, 2023
- No more stickers and hangtags
- Ability to apply for, renew and manage your permits online
  - Manage your resident permit and guest permit through your customer portal
  - Update license plate information in real time as often as you like
  - Have the ability to store "favorite" plates in your portal
  - Only one license plate number can be active on each permit
- No longer submit your vehicle registration
  - Required to submit valid gov't issues ID/driver's licenses and proof of residency
- Enforcement through license plate recognition
- May still apply in-person at Parking Services
- More information coming to our website and in the mail



# What is a Parking Study?

#### • Data Collection

- Parking counts at different times of day throughout the week
- Parking duration how long are vehicles parked
- Identifying objective on-street demand
- Review parking signage
- Curb lane programs (permits, loading, valet)
- Understanding perceptions
  - Residents
  - Businesses
  - Visitors
- Not recommending any solutions





### What We've Heard

- Business driven parking demand
- People who work downtown and park in the neighborhood
- Development creating excess demand on parking
- Visitors having inadequate parking options near their destinations and park on residential streets instead
- 3<sup>rd</sup> Street safety concerns
- Inconsistent or confusing signage including permit zones and current restrictions
- Loading and valet zones
- Desire for more bike facilities, alternative transportation options, and public transit connections



### **Next Steps**

**Spring 2023**: Define Study Area; Determine Data Collection Days & Times

Summer 2023: Form Stakeholder Groups; Collect Data

**Fall/Winter 2023**: Analyze Data; Public Meeting(s) to Present Parking Data

Winter 2023/Spring 2024: Stakeholder Working Group Meetings



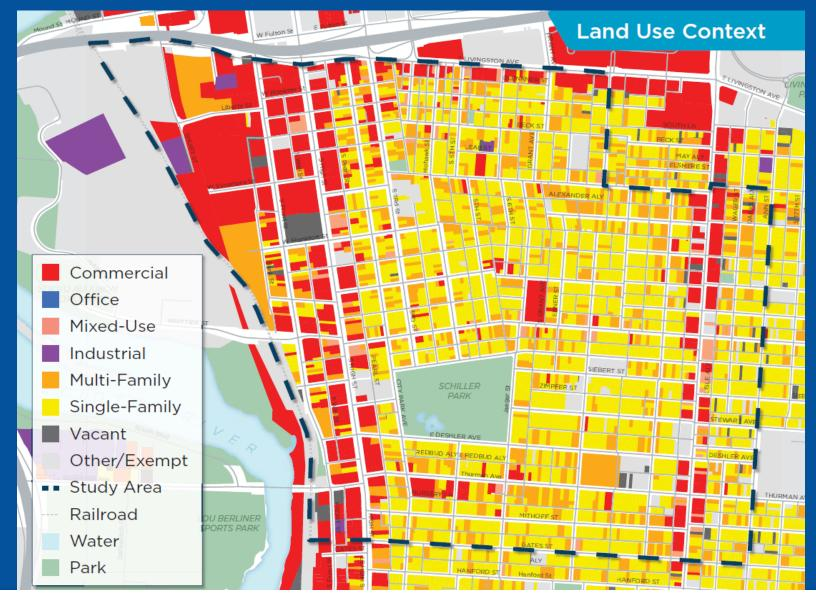
# **Other City Initiatives**

- Columbus Bikeways & Micromobility Plan
- LinkUS
- Vision Zero 2.0
- Thurman Ave Speed Management
- Livingston Ave & 70/71
- Harrison West Scooter Parking
- Mobility Hubs

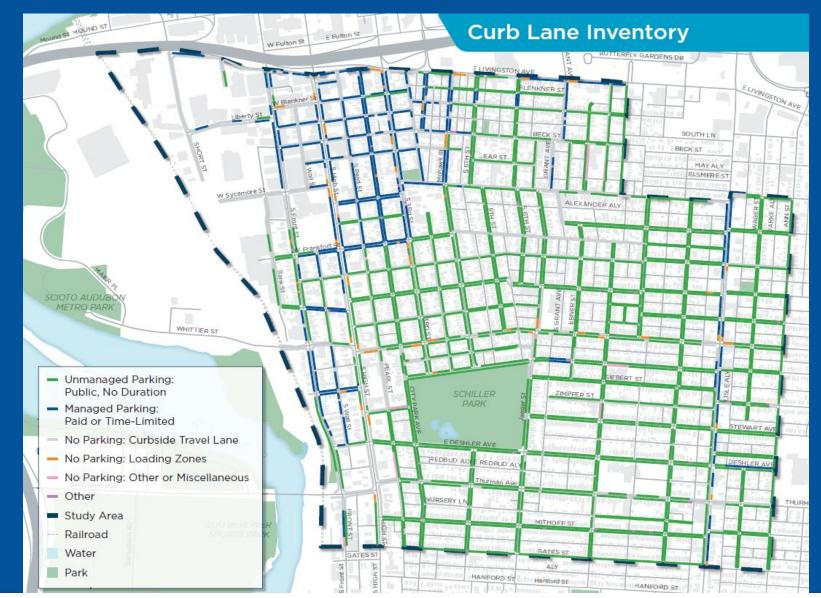




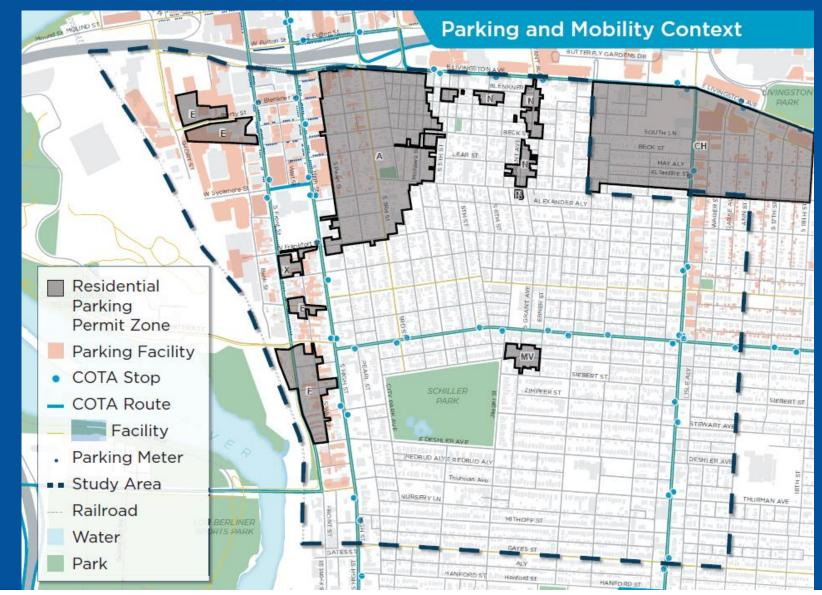
OF







#### THE CITY OF COLUMBUS ANDREW J. GINTHER, MAYOR





### **Points of Interest: Exercise**

- Place color-coded dot on map to identify specific location and document concerns on post-it notes
  - Red: High Demand Parking
  - Orange: Permit Parking
  - Purple: Signage
  - Yellow: General Concern
  - Pink: Specific Issue
  - Blue: Mobility Issue (Bicycle/Pedestrian, Transit Related)
  - Green: Good



### **Contact Us**

Feel free to email additional comments to: Parkingservices@Columbus.gov Bikeways@Columbus.gov LinkUSColumbus.com



